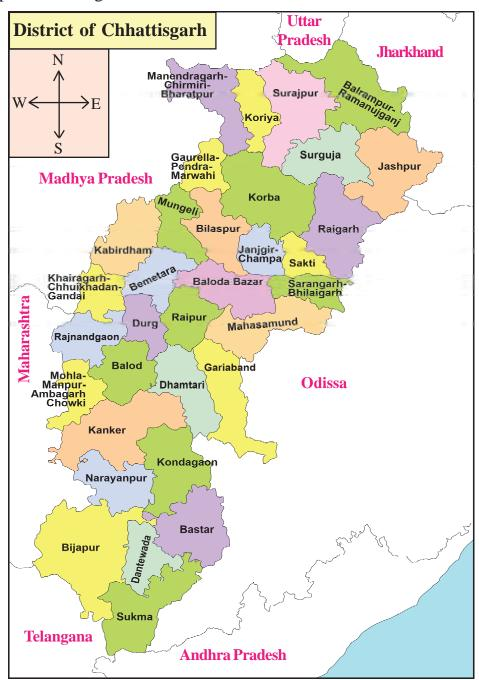
CHAPTER-6

The Map Speaks

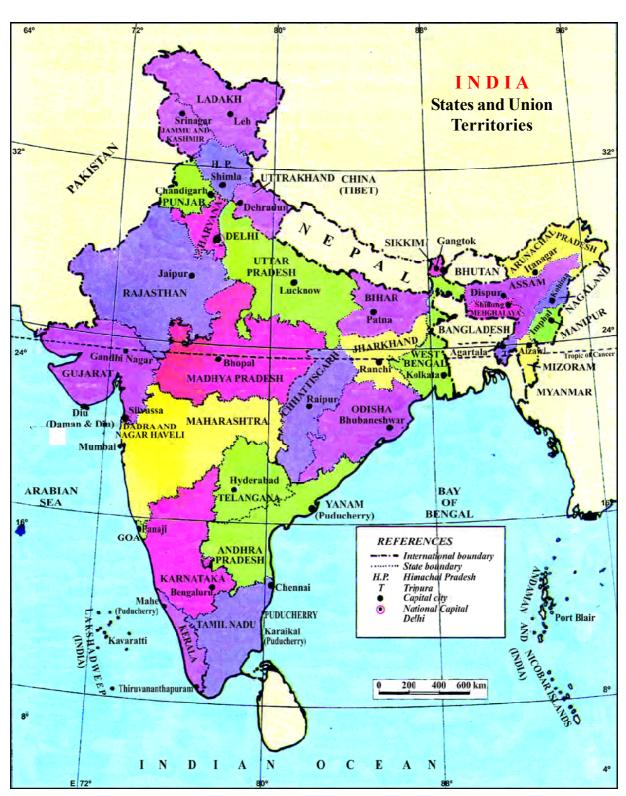
The town/village we live in is a part of the state of Chhattisgarh. Given below is the map of Chhattisgarh.



wall and see.
Name the neighbouring states of Chhattisgarh?
How many districts are there in Chhattisgarh at present?
Write the name of the districts which are to the north of Dhamtari?
Which is the largest district in Chhattisgarh?
Which is the smallest district in Chhattisgarh?
In which district to your friends and relative live, Put a $()$ tick mark or those districts.
Put a $()$ tick mark on the districts you have been visited.
Map of a district
Hang the map of your district on the wall of your classroom and look carefully.
In which district you live?
Name the district to the east & west of your district.
Find the district in which you live in the map. Write the names of the neighbouring district to your district.
Hang your district map observes it and answers.
Write the name of the tehsils of your district?
7. Locate your village, small town & city in the map?

Environmental Studies-5

If somebody comes to visit your district, then in your opinion, what are the places one should visit and why?



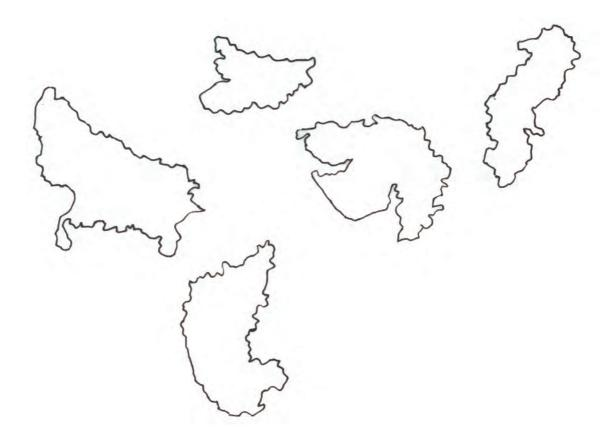
Map of India

Though India is a vast country which is hundreds of kilometres in length and width, it is shown in a small size.

On the previous page is given a map of India. You must have seen this map earlier. Tell where you've seen it?

There are many colonies in our villages and towns. Similarly, there are many states in our country. In the map given, you can see all the states of India.

Identify the shapes of different states given below and write their names?



Which are the neighbouring states surrounding the state of Chhattisgarh? Look at the map, mention the direction of these states.

North	 East	
South	West	

Environmental Studies-5

Look at the lower most tip of India on the given map. There is no state or town shown beyond India's borders? It is because there is sea on the southern side of India.

Identify the sea on the sides of India and colour it blue.

On the map of India, you can see small dots. The dots indicates the location of the capital of that state.

Chhattisgarh is surrounded by land on all sides. Is it the same for Andaman and Nicobar Islands?

Nicobar is surrounded by water on all sides. A piece of land surrounded by water on all sides is called an island. Look for more such islands in the map.

What have we learnt?

Oral Questions

- 1. When was the state of Chhattisgarh founded?
- 2. How many districts are there in Chhattisgarh?
- 3. On the confluence of which three rivers is the Rajim pilgramage situated, in Chhattisgarh?

Written

- 1. Write the names of the neighbouring states of Chhattisgarh. Give their directions too.
- 2. Write the names of the coastal states of India.
- 3. On a map of India, mark the states and their capitals.

Look around

How many states and union territories are there in India? Make a list of their names with their capitals.

